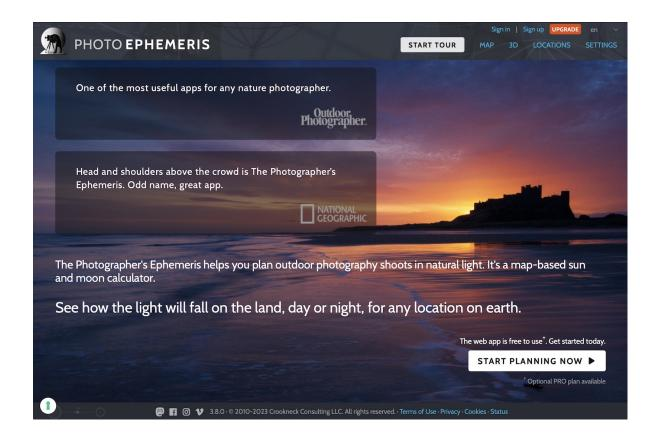
PHOTO EPHEMERIS

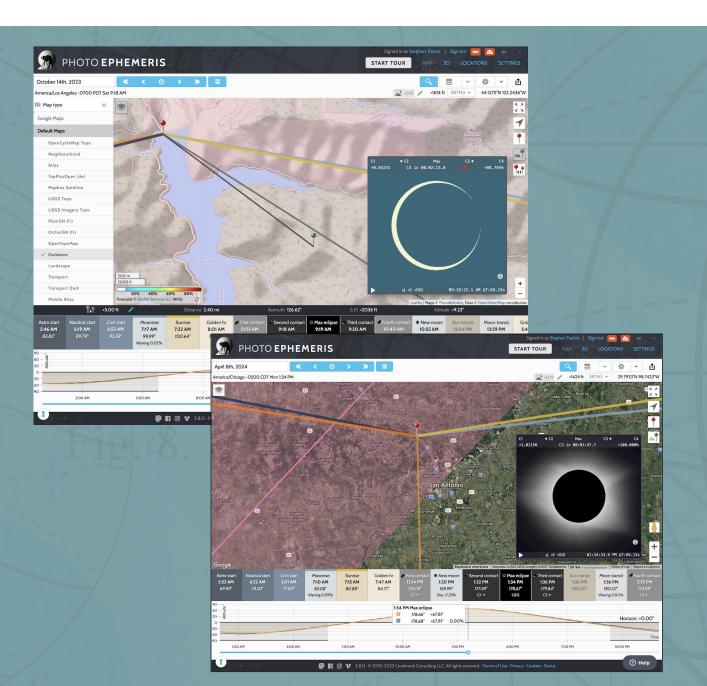
One of the world's bestknown planning tools for outdoor photography

Free web app now comes with comprehensive support for solar eclipse planning



Solar eclipse tools





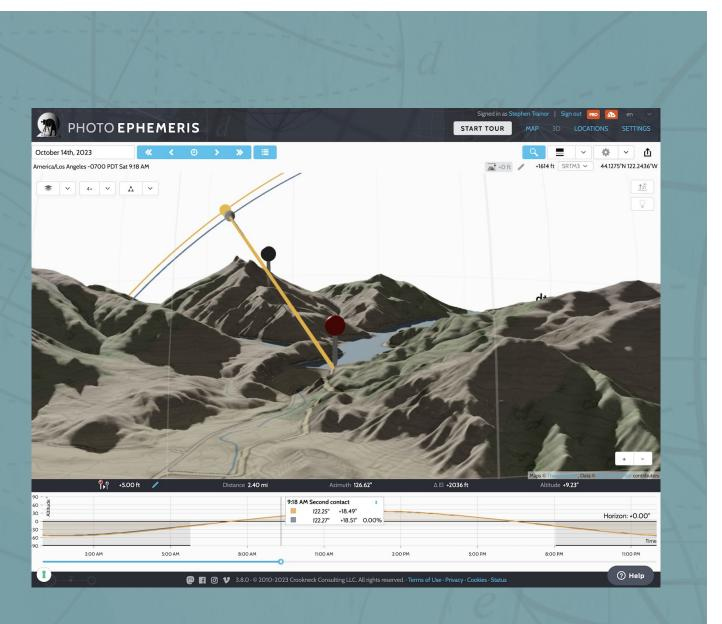
- Free web app runs in the browser
- Sun, Moon position and direction shown clearly
- Multiple map styles (street, topographic, satellite)
- Distance and elevation measurements
- Eclipse timings (local circumstances)
- Eclipse path
- Eclipse simulator

Quickly evaluate different potential locations simply by moving the map pin.

- <u>Tutorials</u>
- Solar Eclipse Planning

3D Terrain Visualization





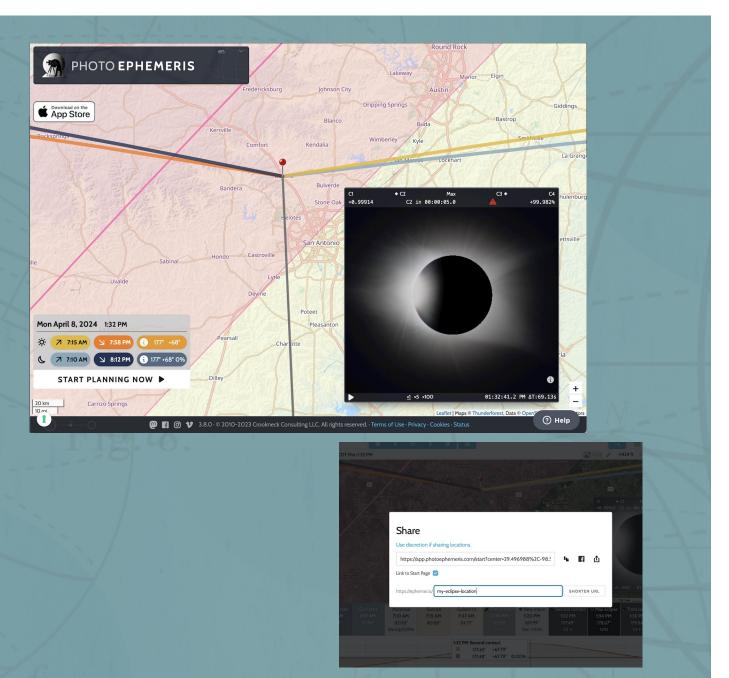
- PRO plan includes 3D terrain visualization
- Check sightlines from shooting location to the Sun/Moon
- Sun and Moon paths visualized

Ensure your eclipse shot is not obscured by surrounding terrain!

3D Terrain

Shareable Links





- Create easily shareable links to any date/time/location, including eclipses
- Custom short links available, e.g. <u>ephemer.is/my-eclipse-location</u>
- Simple, user-friendly landing page for first-time visitors

Share links to locations of interest to your audience

Contact



See how the light will fall on the land, day or night, for any location on Earth

photoephemeris.com

support@photoephemeris.com

Affiliate program available (link)

Discount codes available for your organization, photo club, etc.

Contact

Stephen Trainor, Crookneck Consulting LLC stephen@crookneckconsulting.com

app.photoephemeris.com

